# Utah Council of Land Surveyors Final Subdivision Plat Guidance Document/Model Standard

(Adopted by the Standards and Ethics Committee of the Utah Council of Land Surveyors 2021 revisions August 26, 2021)

(Adopted by the Executive Board of the Utah Council of Land Surveyors September 11, 2021)

(UCLS Final Plat Checklist revised June 22, 2023)

#### 1. Intent

The intent of this document is to provide guidelines and a model standard for Professional Land Surveyors and other land use professionals regarding the laws, ordinances and requirements for the preparation and recording of subdivision plats in the State of Utah.

#### 2. The purposes of a subdivision plat

A final subdivision plat is used to create legal divisions of land in compliance with state law and local ordinances. Lots are created simultaneously, resulting in no junior or senior rights between lots contained within the boundaries of the plat. The final plat can formally dedicate to the public new roads and easements, and to dedicate or convey any other interests as may be required. Lettered parcels may also be created for specific purposes, which do not possess the same rights as lots in the subdivision. The approved final subdivision plat recorded in the office of the county recorder is the culmination of the review and approval process by the applicable governing entity (city or county).

#### 3. State Code

Lands to be subdivided which are located within the boundaries of city or towns incorporated under Utah Code—Title 10—Chapter 2 are governed in accordance with Utah Code 10-9a - Municipal Land Use, Development, and Management Act.

Per Utah Code 10-9a-603. Plat required when land is subdivided – Approval of plat -- Owner acknowledgment, surveyor certification, and underground utility facility owner verification of plat-Recording plat.

(1) Unless exempt under Section <u>10-9a-605</u> or excluded from the definition of subdivision under Section <u>10-9a-103</u>, whenever any land is laid out and platted, the owner of the land shall provide an accurate plat ...

Lands to be subdivided which are located in un-incorporated areas of the county are governed in accordance with Utah Code 17-27a - County Land Use, Development, and Management Act.

Per Utah Code 17-27a-603. Plat required when land is subdivided – Approval of Plat -- Owner acknowledgment, surveyor certification, and underground utility facility owner verification of plat -- Recording plat.

(1) Unless exempt under Section <u>17-27a-605</u> or excluded from the definition of subdivision under Section <u>17-27a-103</u>, whenever any land is laid out and platted, the owner of the land shall provide an accurate plat...

#### 4. Local Ordinances

The subdivision and platting requirements are outlined in Utah Code 10-9a - Municipal Land Use, Development, and Management Act and in Utah Code 17-27a - County Land Use, Development, and Management Act. The authority of cities and counties to adopt their own land use standards is identified in Utah Code 10-9a-104. Municipal Standards and in Utah Code 17-27a-104. County Standards.

- (1) This chapter does not prohibit a municipality [county] from adopting the municipality's [county's] own land use standards.
- (2) Notwithstanding Subsection (1), a municipality [County] may not impose a requirement, regulation, condition, or standard that conflicts with a provision of this chapter, other state law, or federal law.

It is essential to become familiar with the specific subdivision and platting processes of the particular municipality or county in which the proposed subdivision is located. Prior to final approval from the governing body, the approval of various other governmental entities, officers, boards or commissions may also be required. These processes will vary from city to city and from county to county.

#### 5. Map of Boundary Survey (Record of Survey)

The early determination of the exterior boundaries of the proposed final subdivision plat and the parcel(s) to be subdivided is/are essential to the subdivision and plat approval process. Utah Code 10-9a-603(5)(b)(i-iii) and Utah Code 17-27a-603(5)(b)(i-iii) require that a survey of the property described on the subdivision plat be performed in accordance with Section 17-23-17. The Record of Survey (ROS) will identify boundary conflicts which may require the participation of an adjoining landowner and/or title/legal issues which need to be resolved prior to final plat approval. Additionally, the ROS in conjunction with a final subdivision plat should identify the following:

- Existing easements of record
- Observable evidence of unrecorded easements or rights
- Connecting or abutting public or private streets, rights-of-way, public and private easements.
- Appurtenant easements that serve the subject property or facilitate adjoining properties
- New easements outside the boundaries of the subject property which may be needed to serve the proposed subdivision.

An ALTA/NSPS Land Title Survey of the subject property may also meet the foregoing Record of Survey requirements and recommendations.

#### 6. Plat Naming Convention

The name used to identify the final subdivision plat is an important element, yet one that is often given minimal consideration by the surveyor and/or the client. **Utah Code 10-9a-603(1)(a)** and **Utah Code 17-27a-603(1)(a)** require simply, "a subdivision name that is distinct from any subdivision name on a plat recorded in the county recorder's office."

The surveyor should check with the County Recorder to ensure that the proposed subdivision name has not already been used.

In order to avoid confusion, the use of names which are overly similar to existing subdivision names should be avoided. Multiple phases with the same subdivision name should be identified as "Phase 1, Phase 2 or No. 1, No. 2" and so forth. It is recommend that lots within different phases of the same subdivision be numbered sequentially without regard to phase lines, or may be distinctly numbered as 101, 102, 103 in Phase 1, 201, 202, 203 in Phase 2, 301, 302, 303 in Phase 3 and so forth.

Include Quarter Section, Section, Township and Range, Salt Lake Base & Meridian (Uintah Special Meridian, or City plat, if applicable), and name of the governing agency along with the subdivision name.

#### 7. Surveyor's Certificate

As with other types of surveys, a Professional Land Surveyor preparing a final subdivision is required to certify his or her work.

Professional Land Surveyor is defined in Utah Code 58-22 - Professional Engineers and Professional Land Surveyors Licensing Act as follows:

**58-22-102(12)** "Professional land surveyor" means an individual licensed under this chapter as a professional land surveyor.

The terms, "Registered Land Surveyor, Licensed Land Surveyor, or Land Surveyor do not appear as legal terms under Utah State Code, and therefore should not be used.

The requirement for a surveyor's certificate is outlined in Utah Code 10-9a-603 and 17-27a-603.

- (6)(a) A county recorder may not record a plat unless: [County], subject to Subsection 17-27a-604(1):
- (b) The surveyor making the plat shall certify that the surveyor:
- (i) holds a license in accordance with Title 58, Chapter 22, Professional Engineers and Professional Land Surveyors Licensing Act;
- (ii) has completed a survey of the property described on the plat in accordance with Section 17-23-17 and has verified all measurements; and
- (iii) has placed monuments as represented on the plat.

An example of a Surveyor's Certificate for a final subdivision plat is shown below:

#### **SURVEYOR'S CERTIFICATE**

I, NAME OF PROFESSIONAL LAND SURVEYOR, do hereby certify that I am a Professional Land Surveyor, and that I hold License No. \_\_\_\_\_\_\_, in accordance with Title 58, Chapter 22, of the Professional Engineers and Land Surveyors Act; I further certify that by authority of the owners I have completed a survey of the property described on this subdivision plat in accordance with Section 17-23-17, have verified all measurements, and have subdivided said tract of land into lots and streets, together with easements, hereafter to be known as NAME OF SUBDIVISION AND PHASE NUMBER IF APPLICABLE and that the same has been correctly surveyed and monumented on the ground as shown on this plat.

The Surveyor's Certificate will state the intent of the subdivision plat such as, "and have subdivided said tract of land into lots and streets, together with easements, hereafter to be known as." It is important to revise the Surveyor's Certificate as may be applicable; when a subdivision does not include streets, or includes public and private streets, includes lettered parcels, etc.

A reference to the filed record of survey upon which the boundaries of the proposed subdivision were based, as filed in the office of the County Surveyor, should be noted on the plat or included as part of the Surveyor's Certificate.

It is important to note that although there is often additional information required to be shown on the subdivision plat by various approving entities, such as locations of fire hydrants and streetlights, information contained in seismic studies or geotechnical reports or other non-survey related information, the Professional Land Surveyor is not certifying as to the accuracy of these items. These items should be noted on the subdivision plat for information only.

#### 8. Owner's Dedication and Consent to Record

The owner's dedication on a recorded subdivision plat serves, "as a dedication of all streets and other public places, and vests the fee of those parcels of land in the municipality (or county) for the public for the uses named or intended on the plat" [see (10-9A-607(1) and 17-27a-607(1)].

The requirement for the Owner's Dedication is outlined in Utah Code 10-9a-603 and 17-27a-603.

- (4)(a) A plat may not be submitted to a county recorder for recording unless, [subject to Subsection 17-27a-604(2)]:
- (i) prior to recordation, each owner of record of land described on the plat has signed the owner's dedication as shown on the plat; and
- (ii) the signature of each owner described in Subsection (4)(a)(i) is acknowledged as provided by law.

The Owner's Dedication and Consent to Record should specifically address the types of dedications, conveyances, or easements included and created as a result of the recorded subdivision plat. Additional language is needed in the Owner's Dedication and Consent to Record to clarify the intent of the plat. The following owner's dedication is a preferred example:

#### OWNER'S DEDICATION AND CONSENT TO RECORD

Know all men by these presents that the undersigned are the owners of the above described tract of land, and hereby cause the same to be divided into lots, parcels and streets, together with easements as set forth to be hereafter known as

#### (Name of Subdivision/Plat)

and do hereby dedicate for the perpetual use of the public all roads and other areas shown on this plat as intended for public use. The undersigned owner hereby conveys to any and all public utility companies a perpetual, non-exclusive easement over the public utility easements shown on this plat, the same to be used for the installation, maintenance and operation of utility lines and facilities. The undersigned owners also hereby convey any other easements as shown and/or noted on this plat to the parties indicated and for the purposes shown and/or noted hereon.

Any other easements shown on the plat should specify to whom the easement(s) is/are being conveyed, and for what purpose i.e. "20 foot wide Storm Drain Easement hereby conveyed to (NAME OF CITY or COUNTY). Alternatively the owner's dedication needs to specifically

address each easement shown on the face of the plat. The words "hereby conveyed" or "hereby dedicated" should be used in lieu of "to be conveyed" or "to be dedicated" to avoid confusion.

The Owner's Dedication is to be signed by all owners of record. Some jurisdictions may also require any person or entity having an ownership interest, such as lenders, to sign the Owner's Dedication or a separate Consent to Record document. The signature line for each owner shall include the name of the owner, title or representative capacity, if any. For example, John Doe may sign as an individual, John Doe as President of XYZ, Incorporated, John Doe as Managing Member of Doe Head, LLC, John Doe as Trustee of the John and Jane Doe Trust, and so forth.

#### 9. Acknowledgments

The signature of each owner shown on the plat or on a separate Consent to Record document must be acknowledged by a Notary Public. The acknowledgment may be in the long form with specific language relating to each type of ownership such as an Individual, Corporation, Trust, Limited Liability Company, or Partnership. Alternatively, a more generic acknowledgment known as "Statutory Short Form of Acknowledgment" may be used as shown in **Utah Code 57-2a-7.** Form of Acknowledgment.

Utah Code 46-1-16 outlines the requirements of Notary Publics as it pertains to the official signature, official seal and seal impression. Each document to be submitted for recordation must be signed by the Notary Public, and typically must be sealed with the Official seal of the Notary Public. It is recommended that the Notary's official seal be excluded from annexation, subdivision, or other maps or plats to avoid smearing and smudging the ink from the Notary's seal. The Notary's official seal may be eliminated, subject to the following to the requirements contained in 46-1-16(7).

- (7) Except for a notarial certificate that is completed as part of a remote notarization, a notarial certificate on an annexation, subdivision, or other map or plat is considered complete without the imprint of the notary's official seal if:
- (a) the notary signs the notarial certificate in permanent ink; and
- (b) the following appear below or immediately adjacent to the notary's signature:
- (i) the notary's name and commission number appears exactly as indicated on the notary's commission;
- (ii) the words "A notary public commissioned in Utah"; and
- (iii) the expiration date of the notary's commission.

An example of the "Statutory Short Form of Acknowledgment" combined with **Utah Code 46-1-16** is shown below.

State of)	
: ss County of)	
The foregoing instrument was acknowledging, title or representative	s acknowledged before me this (date) by (person e capacity, if any).
	(Signature of Person Taking Acknowledgment)
Notary Public Name:	
Commission Number:	
My commission expires:	

A Notary Public Commissioned in Utah

#### 10. Approval Blocks

Prior to recordation of a final subdivision plat, final approval will be required from the governing body along with the approval of various other officers, entities, boards, commissions, utility companies, culinary water and sanitary sewer districts, and/or other special service districts. These will vary by district, city and county. Approval blocks with signatures for some, or all of those officers and entities may be required to be shown on the plat.

The approval blocks and signatures required on the plat are designated by the municipality, as stated in **Utah Code 10-9a-604(1)** or as designated by the County, as stated in **Utah Code 17-27a-604(1)**.

- (b) the plat has been approved by:
- (i) the land use authority of the municipality [county] in which the land described in the plat is located; and
- (ii) other officers that the municipality [county] designates in its ordinance; and
- (c) all approvals described in Subsection (1)(b) are entered in writing on the plat by the designated officers.
- (d) if the person submitting the plat intends the plat to be or if the plat is part of a community association subject to Title 57 Chapter 8a, Community Association Act, the plat includes language conveying to the association, as that term is defined in Section 57-8a-102, all common areas, as that term is defined in Section 57-8a-102.

While many municipalities within the same county may have similar requirements when it comes to approval blocks, there are differences nonetheless. It is important to contact the specific municipality or county for the specific requirements of that entity. Do not assume that the approval blocks required in one municipality or county will be the same in a neighboring municipality or county. The Professional Land Surveyor should make certain that the approval and signature blocks included are the appropriate blocks required by the particular municipality or county in accordance with current ordinances and requirements. It is important to contact the specific city or county for the specific requirements of that entity.

<u>10-9a-603</u> and <u>17-27a-603</u>. Plat required when land is subdivided -- Approval of plat -- Owner acknowledgment, surveyor certification, and underground utility facility owner approval of plat -- Recording plat.

- (2)(a) Subject to Subsections (3), (4), and (5), if the plat conforms to the municipality's [County's] ordinances and this part and has been approved by the culinary water authority and the sanitary sewer authority, and the local health department, defined in Section 26a-1-102, if the local health department and the municipality consider the local health department's necessary, the municipality [county] shall approve the plat.
- (b) Municipalities [Counties] are encouraged to receive a recommendation from the fire authority and the public safety answering point before approving a plat.
- (3) The municipality [county] may withhold an otherwise valid plat approval until the owner of the land provides the legislative body with a tax clearance indicating that all taxes, interest, and penalties owing on the land have been paid. (5)(a) A county recorder may not record a plat unless: [(county], subject to Subsection 17-27a-604(1):
- (c)(i) To the extent possible, the surveyor shall consult with the owner or operator of an existing or proposed underground facility or utility facility within the proposed subdivision, or a representative designated by the owner or operator, to verify the accuracy of the surveyor's depiction of the;
- (A) boundary, course, dimensions, and intended use of the public rights-of-way, public or private easement, or grants of record;
- (B) location of an existing underground facility and utility facility; and
- (C) physical restrictions governing the location of the underground facility and utility facility within the subdivision.
- (ii) The cooperation of an owner or operator under Subsection (54)(c)(i):
- (A) indicates only that the plat approximates the location of the existing underground and utility facilities but does not warrant or verify their precise location; and
- (B) does not affect a right that the owner or operator has under Title 54, Chapter 8a, Damage to Underground Utility Facilities, a recorded easement or right-of-way, the law applicable to prescriptive rights or any other provision of law.
- (5)(a) After the plat has been acknowledged, certified, and approved, the owner of the land shall, within the time period designated by ordinance, record the plat in the county recorder's office in the county in which the lands platted and laid out are situated.

### **10-9a-604.** Subdivision plat approval procedure -- Effect of not complying.

- (1) A person may not submit a subdivision plat to the county recorder's office for recording unless:
- (a) the person has complied with the requirements of Subsection 10-9a-603(5)(a);
- (b) the plat has been approved by:
- (i) the land use authority of the municipality in which the land described in the plat is located; and
- (ii) other officers that the municipality designates in its ordinance; and (c) all approvals described in Subsection (1)(b) are entered in writing on the plat
- by the designated officers

- (d) if the person submitting the plat intends the plat to be or if the plat is part of a community association subject to <u>Title 57</u>, <u>Chapter 8a</u>, <u>Community Association Act</u>, the plat includes language conveying to the association, as that term is defined in Section <u>57-8a-102</u>, all common areas, as that term is defined in Section <u>57-8a-102</u>.
- (2) A subdivision plat recorded without the signatures required under this section is void.
- (3) A transfer of land pursuant to a void plat is voidable by the land use authority.

#### 17-27a-604. Subdivision plat approval procedure -- Effect of not complying.

- (1) A person may not submit a subdivision plat to the county recorder's office for recording unless:
- (a) the person has complied with the requirements of Subsection 17-27a-604(5)(a);
- (b) the plat has been approved by:
- (i) the land use authority of the:
- (ii) (A) county in whose unincorporated area the land described in the plat is located; or
- (iii)(B) mountainous planning district in whose area the land described in the plat is located; and
- (iv)other officers that the county designates in its ordinance
- (c) all approvals described in Subsection (1)(b) are entered in writing on the plat by designated officers; and
- (d) if the person submitting the plat intends the plat to be or if the plat is part of a community association subject to <u>Title 57</u>, <u>Chapter 8a</u>, <u>Community Association Act</u>, the plat includes language conveying to the association, as that term is defined in Section <u>57-8a-102</u>, all common areas, as that term is defined in Section <u>57-8a-102</u>.
- (2) An owner of a platted lot is the owner of record sufficient to re-subdivide the lot if the owner's platted lot is not part of a community association subject to Title 57, Chapter 8a, Community Association Act.
- (3) A plat recorded without the signatures required under this section is void.
- (4) A transfer of land pursuant to a void plat is voidable by the land use authority.

#### 11. Easements

<u>Existing easements of record</u> within the boundaries, or appurtenant to the subdivision, are to be shown on the plat along with the recording information.

<u>Public Utility Easements conveyed by plat.</u> Public Utility Easements are best conveyed by a subdivision plat and may be shown graphically with or without their own specific legal description. The plat should include language in the owner's dedication that conveys a perpetual, non-exclusive easement over the public utility easements shown on this plat, the same to be used for the installation, maintenance and operation of utility lines and facilities (see example under "Owner's Dedication and Consent to Record" on page 4 of this document).

Other Easements conveyed by plat. Other easements may be created by the plat, in which case the owner's dedication must be amended either: (a) to include general language such as, "The undersigned owners also hereby convey any other easements as shown on this plat to the parties indicated and for the purposes shown hereon." This language allows other easements to be conveyed by the plat, while at the same time eliminating an excessively long owner's dedication

(see example under "Owner's Dedication and Consent to Record" on page 4 of this document), or (b) to specifically address each easement being created by the owners when they sign the plat as part of the owner's dedication. The dedication must specifically address the grantee(s) of each easement being conveyed and for what purposes the easement can be used.

Any other easements shown on the plat should specify to whom the easement is being conveyed, and for what purpose, i.e., "20 foot wide Storm Drain Easement hereby conveyed to (NAME OF CITY or COUNTY).

Easements may be conveyed by separate document. Some easements such as those for access, drainage, and other rights or easements associated with commercial subdivisions may be better conveyed by a separate document that is fully executed and recorded prior to or concurrent with recordation of the subdivision plat. These easements should be referenced by recording information on the final plat. These separately recorded easements can be released or modified without plat amendment. Maintenance, access, and other pertinent clauses can be more appropriately included on the easement document rather than on a subdivision plat.

Easements may be conveyed after recordation of the subdivision plat. In some instances, conveyance of certain easements may not be able to be recorded prior to recordation of the subdivision plat. In these situations, the subdivision plat should note those easements which are intended to be conveyed by separate documents after recordation of the final subdivision plat. However, this practice is discouraged and should be avoided, whenever possible.

#### 12. Planned Unit Developments (P.U.D.) Plats

A Planned Unit Development (PUD) provides an alternative to the traditional approach to subdividing property. It allows the property owner the option to vary the jurisdiction's subdivision requirements in exchange for open space, recreational amenities and a different overall design. It allows for the use of innovative methods and concepts not readily available under traditional subdivision and zoning methods. Typical examples may include reduced private street widths, reduced building setbacks, and reduced lot sizes in exchange for additional open space and other amenities.

A Planned Unit Development may be residential, commercial, office, industrial, or a combination thereof. Flexibility to suspend requirements imposed elsewhere is not conferred upon the PUD applicant as a matter of right, but is in all cases subject to a finding by the jurisdiction that the objectives of subdivision requirements are served.

The PUD is a mechanism used to subdivide lots or parcels for the purpose of separate ownership. In most jurisdictions, PUD's are processed following the same platting procedures and requirements as a standard subdivision plat. When preparing a plat for a PUD it is important to revise the language of the surveyor's certificate and owner's dedication to reflect the intent of the Planned Unit Development.

Planned Unit Developments (PUDs) may include attached housing units/lot along with common ownership areas, Although PUDs are not specifically addressed in State Code, common or community area parcels are addressed in Utah Code 10-9a-606 and 17-27a-606.

<u>10-9a-606</u> and <u>17-27a-606</u>. Common or community area parcels on a plat -- No separate ownership - Ownership interest equally divided among other parcels on plat and included in description of other parcels.

- (1) As used in this section:
  - (a) "Association" means the same as that term is defined in:
    - (i) regarding a common area, Section 57-8a-102; and
    - (ii) regarding a common area and facility, Section 57-8-3.
  - (b) "Common area" means the same as that term is defined in Section 57-8a-102.
  - (c) "Common area and facility" means the same as that term is defined in Section 57-8-3.
  - (d) "Declarant" means the same as that term is defined in:
    - (i) regarding a common area, Section 57-8a-102; and
    - (ii) regarding a common area and facility, Section 57-8-3.
  - (e) "Declaration," regarding a common area and facility, means the same as that term is defined in Section 57-8-3.
  - (f) "Period of administrative control" means the same as that term is defined in:
    - (i) regarding a common area, Section 57-8a-102; and
    - (ii) regarding a common area and facility, Section 57-8-3.
- (2) A person may not separately own, convey, or modify a parcel designated as a common area or common area and facility, on a plat recorded in compliance with this part, independent of the other lots, units, or parcels created by the plat unless:
  - (a) an association holds in trust the parcel designated as a common area for the owners of the other lots, units, or parcels created by the plat; or
  - (b) the conveyance or modification is approved under Subsection (5).
- (3) If a conveyance or modification of a common area or common area and facility is approved in accordance with Subsection (5), the person who presents the instrument of conveyance to a county recorder shall:
  - (a) attach a notice of the approval described in Subsection (5) as an exhibit to the document of conveyance; or
  - (b) record a notice of the approval described in Subsection (5) concurrently with the conveyance as a separate document.
- (4) When a plat contains a common area or common area and facility:
  - (a) for purposes of assessment, each parcel that the plat creates has an equal ownership interest in the common area or common area and facility within the plat, unless the plat or an accompanying recorded document indicates a different division of interest for assessment purposes; and
  - (b) each instrument describing a parcel on the plat by the parcel's identifying plat number implicitly includes the ownership interest in the common area or common area and facility, even if that ownership interest is not explicitly stated in the instrument.
- (5) Notwithstanding Subsection (2), a person may modify the size or location of or separately convey a common area or common area and facility if the following approve the conveyance or modification:
  - (a) the local government;
  - (b) (i) for a common area that an association owns, 67% of the voting interests in the association; or
    - (ii) for a common area that an association does not own, or for a common area and facility, 67% of the owners of lots, units, and parcels designated on a plat that is subject to a declaration and on which the common area or common area and facility is included; and
  - (c) during the period of administrative control, the declarant.

#### 13. Subdivision Amendments.

The requirements for amending, vacating or altering a subdivision plat are outlined in Utah Code 10-9a-608 and 17-27a-608.

- (1) (a) A fee owner of land, as shown on the last county assessment roll, in a subdivision that has been laid out and platted as provided in this part may file a written petition with the land use authority to request a subdivision amendment.
  - (b) Upon filing a written petition to request a subdivision amendment under Subsection (1)(a), the owner shall prepare and, if approved by the land use authority, record a plat in accordance with Section 10-9a-603 [17-27a-603] that:
    - (i) depicts only the portion of the subdivision that is proposed to be amended;
    - (ii) includes a plat name distinguishing the amended plat from the original plat;
    - (iii) describes the differences between the amended plat and the original plat; and
    - (iv) includes references to the original plat.
  - (c) If a petition is filed under Subsection (1)(a), the land use authority shall provide notice of the petition by mail, email, or other effective means to each affected entity that provides a service to an owner of record of the portion of the plat that is being vacated or amended at least 10 calendar days before the land use authority may approve the petition for a subdivision amendment.
  - (d) If a petition is filed under Subsection (1)(a), the land use authority shall hold a public hearing within 45 days after the day on which the petition is filed if:
    - (i) any owner within the plat notifies the municipality of the owner's objection in writing within 10 days of mailed notification; or
    - (ii) a public hearing is required because all of the owners in the subdivision have not signed the revised plat.
- (2) Unless a local ordinance provides otherwise, the public hearing requirement of Subsection (1)(d) does not apply and a land use authority may consider at a public meeting an owner's petition for a subdivision amendment if:
  - (a) the petition seeks to:
    - (i) join two or more of the petitioner fee owner's contiguous lots;
    - (ii) subdivide one or more of the petitioning fee owner's lots, if the subdivision will not result in a violation of a land use ordinance or a development condition;
    - (iii) adjust the lot lines of adjoining lots or parcels if the fee owners of each of the adjoining lots or parcels join in the petition, regardless of whether the lots or parcels are located in the same subdivision;
    - (iv) on a lot owned by the petitioning fee owner, adjust an internal lot restriction imposed by the local political subdivision; or
    - (v) alter the plat in a manner that does not change existing boundaries or other attributes of lots within the subdivision that are not:
      - (A) owned by the petitioner; or
      - (B) designated as a common area; and
  - (b) notice has been given to adjacent property owners in accordance with any applicable local ordinance.
- (3) A petition under Subsection (1)(a) that contains a request to amend a public street or municipal utility easement is also subject to Section 10-9a-609.5 [17-27a-609.5].
- (4) A petition under Subsection (1)(a) that contains a request to amend an entire plat or a portion of a plat shall include:
  - (a) the name and address of each owner of record of the land contained in the entire plat or on that portion of the plat described in the petition; and

- (b) the signature of each owner described in Subsection (4)(a) who consents to the petition.
- (5)(a) The owners of record of adjacent parcels that are described by either a metes and bounds description or by a recorded plat may exchange title to portions of those parcels if the exchange of title is approved by the land use authority in accordance with Subsection (5)(b).
  - (b) The land use authority shall approve an exchange of title under Subsection (5)(a) if the exchange of title will not result in a violation of any land use ordinance.
  - (c) If an exchange of title is approved under Subsection (5)(b):
    - (i) a notice of approval shall be recorded in the office of the county recorder which:
      - (A) is executed by each owner included in the exchange and by the land use authority;
      - (B) contains an acknowledgment for each party executing the notice in accordance with the provisions of Title 57, Chapter 2a, Recognition of Acknowledgments Act; and
      - (C) recites the descriptions of both the original parcels and the parcels created by the exchange of title; and
    - (ii) a document of conveyance shall be recorded in the office of the county recorder.
  - (d) A notice of approval recorded under this Subsection (5) does not act as a conveyance of title to real property and is not required in order to record a document conveying title to real property.
- (6)(a) The name of a recorded subdivision may be changed by recording an amended plat making that change, as provided in this section and subject to Subsection (6)(c).
  - (b) The surveyor preparing the amended plat shall certify that the surveyor:
    - (i) holds a license in accordance with Title 58, Chapter 22, Professional Engineers and Professional Land Surveyors Licensing Act;
    - (ii) has completed a survey of the property described on the plat in accordance with Section 17-23-17 and has verified all measurements; and
    - (iii) has placed monuments as represented on the plat.
  - (c) An owner of land may not submit for recording an amended plat that gives the subdivision described in the amended plat the same name as a subdivision in a plat already recorded in the county recorder's office.
  - (d) Except as provided in Subsection (6)(a), the recording of a declaration or other document that purports to change the name of a recorded plat is void.

An amended plat contains the same elements as a regular subdivision plat such as a surveyor's certificate and owner's dedication. Amendments and vacations to recorded subdivisions may include public streets, easements and other dedications or conveyances. When preparing an amended plat the language of the surveyor's certificate and Owner's Dedication and Consent to Record will be revised to reflect the intent of the plat amendment. Only the owners of property within the boundaries of the property depicted and described on the amended plat shall be required to sign the amended plat under the Owner's Dedication and Consent to Record.

Amended plat naming convention: Amended plats should avoid the use of overly inclusive naming conventions. For example, when amending lots 105 and 106 in Happy Valley Subdivision Phase 1 (a 20 lot subdivision), the name "Happy Valley Subdivision Phase 1 Amended" would be overly inclusive, whereas "Happy Valley Subdivision Phase 1, Lots 105 and 106 Amended" would specifically define the amendment. This convention also allows further amendments within the same plat while avoiding the use of names such as "Happy Valley Subdivision Phase 1 Amended, 2<sup>nd</sup> Amended, 3<sup>rd</sup> Amended, etc." Alternatively, an amended plat may be given an entirely different name which includes reference to the portions of the plat to be

amended, for example, "Sad Mountain Subdivision (Amending Lots 116 -120 of Happy Valley Subdivision)."

<u>Public Vacations</u> are the governing agency's formal vote to abandon a public's interest or ownership in real property. Public dedications typically have a reversionary interest. When land dedicated for parks, open space or other public spaces are vacated the interest or fee title reverts to the original owner or their successors. Dedicated public streets will typically revert to the owner of the abutting property to which it was attached when the dedication was executed.

# <u>72-5-105</u>. Highways, streets, or roads once established continue until abandoned -- Temporary closure.

- (1) Except as provided in Subsections (3) and (7), all public highways, streets, or roads once established shall continue to be highways, streets, or roads until formally abandoned or vacated by written order, resolution, or ordinance resolution of a highway authority having jurisdiction or by court decree, and the written order, resolution, ordinance, or court decree has been duly recorded in the office of the recorder of the county or counties where the highway, street, or road is located.
- (2)(a) For purposes of assessment, upon the recordation of an order executed by the proper authority with the county recorder's office, title to the vacated or abandoned highway, street, or road shall vest to the adjoining record owners, with one-half of the width of the highway, street, or road assessed to each of the adjoining owners.
- (b) Provided, however, that should a description of an owner of record extend into the vacated or abandoned highway, street, or road that portion of the vacated or abandoned highway, street, or road shall vest in the record owner, with the remainder of the highway, street, or road vested as otherwise provided in this Subsection (2).
- (c) Title to a highway, street, or road that a local highway authority closes to vehicular traffic under Subsection (3) or (7) remains vested in the city.

The requirements for vacating streets, rights-of-way, or easements are outlined in **Utah Code**10-9a-609.5 and 17-27a-609.5. Streets, rights-of-way, or easements may be vacated by passage of an ordinance when it is determined that the vacation is for good cause and that the public interest will not be materially injured. A copy of the vacating ordinance or a plat reflecting the vacation is recorded in the title record. The vacating action of the legislative body operates as a revocation of the acceptance and the relinquishment of the municipality's fee in the vacated portion of the street, right-of-way or easement. The vacation does not impair any right-of-way or easement of any lot owner or the franchise rights of any public utility.

Although streets or portions of streets may be vacated by an ordinance, there are occasions when adequately describing the area to be vacated is difficult to describe clearly with an ordinance. In those situations an amended plat may still be the preferred method. Authorized signature(s) by the public agency vacating the public dedication are required and the Owner's Dedication and Consent to Record should be revised accordingly.

<u>Plat Corrections:</u> When an existing recorded plat is discovered to contain errors which fail to conform with the owner's intended purpose due to surveying or scrivener's errors, the plat may be corrected as provided in Section 10-9a-609(6) or 17-27a-609(6) and in conformance with Section <u>57-3-106</u>. Minor typographical or clerical errors may be corrected by recording an affidavit or other appropriate instrument typically in the form of a Surveyor's Affidavit or an Owner's Affidavit. The affidavit should explain the nature of the error and its correction in a

manner that clearly indicates the extent of the correction. Graphical exhibits depicting the correction are encouraged.

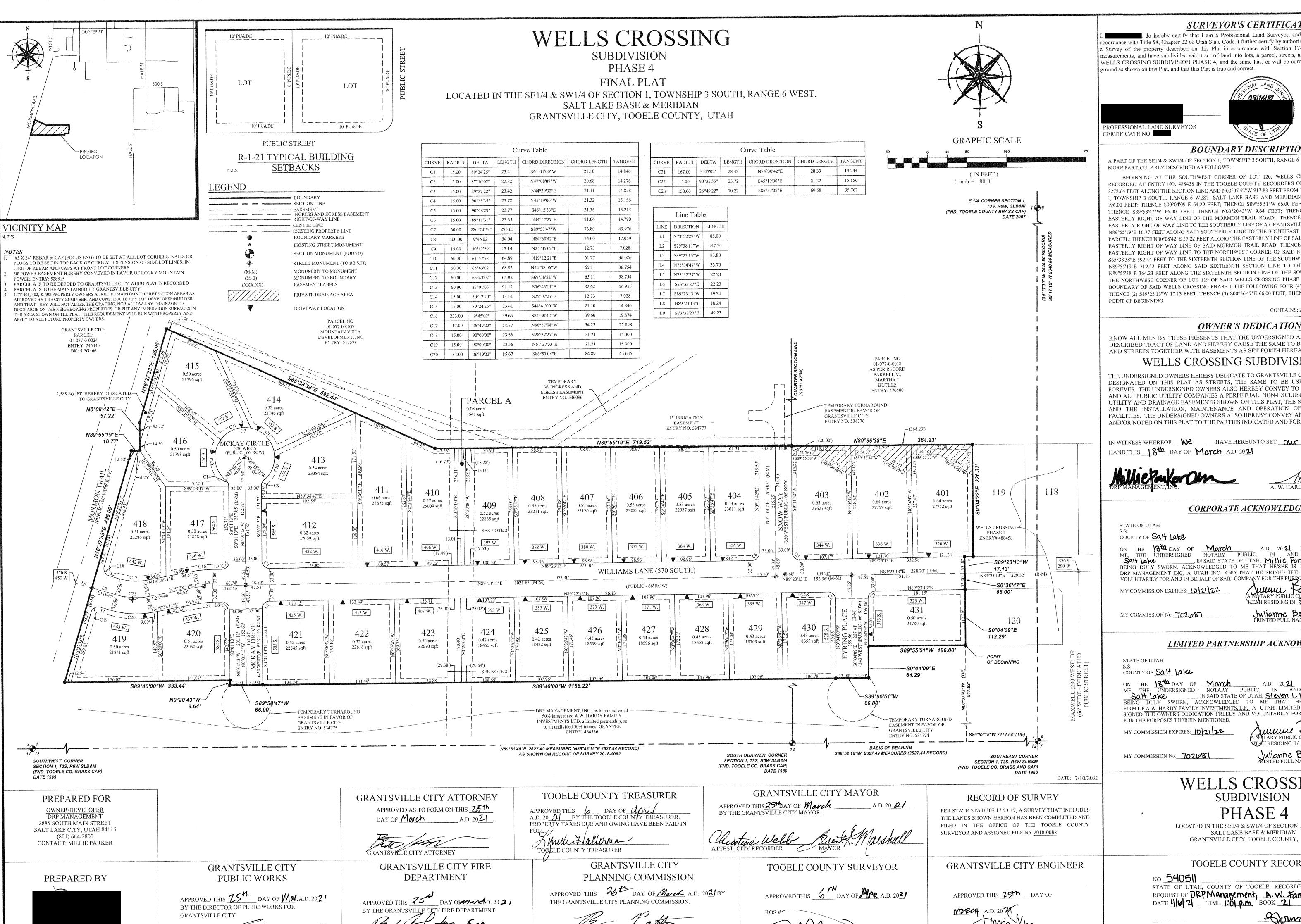
More extensive corrections may require the preparation of a Corrected Plat which should be reexecuted and re-recorded by all parties who executed the original document. Corrections are limited to assure conformance with the original intent of the parties and may not be used to alter, amend or change the recorded plat from the original intent. The purpose of the correction is to relate back to the original document, to reform the language of that document, and to bring the document into conformance with the original intention of the parties. All documents which refer to the original document are construed as incorporating the corrected document.

#### 14. Checklist

### **Utah Council of Land Surveyors Final Plat Checklist**

	Plat name shall include approved [Name (Phase No.) (Minor) (Sub/PUD/Condo) (Prior Plat Lot(s)/Unit(s) Amended)].
	Along with the official plat name include the following plat(s), street(s), lot(s), and/or unit(s) being vacated and/or amended), 1/4 Section, Section, Township and Range, and the name of the governing agency. Subdivision name is to be distinct from any name on a plat recorded in the county recorder's office [10-9a-603(2)(a), 17-27a-603(2)(a)].
	Plat to be signed, sealed, and certified by a Professional Land Surveyor (PLS).
	o Plat formatted to fit on a 24"x 36" sheet(s) with a north arrow, and both written & graphic scales.
	<ul> <li>Legend required for all symbols and line types depicted.</li> </ul>
	Exterior boundary to agree with existing or proposed division lines as depicted on filed or approved Record of Survey ROS Map(s) (17-23-17).
	<ul> <li>Exterior boundary clearly defined (heavy line) with POB, lines, and curves labeled.</li> </ul>
	<ul> <li>Boundary tied spatially to at least two existing (found) clearly described (with date stampings) PLSS monuments or other monuments of record. Basis of bearings (B of B) identified between two PLSS monuments or other found monuments of record.</li> </ul>
	<ul> <li>Written legal description to agree with exterior boundary labels, ties to monuments, and Basis of Bearing.</li> </ul>
	<ul> <li>Show recording information for adjoining plats of record and to vesting documents for adjoining parcels.</li> </ul>
	<ul> <li>Plat boundary checked spatially for harmony with legal descriptions for adjoining parcels and plats.</li> </ul>
	o Review narrative on filed and/or approved ROS Map(s) for an explanation of found evidence or deed elements
	used to reestablish or retrace each existing division line (excluding free lines) on the exterior boundary.  o Exterior boundary angle points on existing division lines shall be recovered or set.
	Connecting or abutting streets to agree with streets as depicted on recorded subdivision or road dedication plats.
	o Centerlines and widths of all existing streets (within 200 feet of exterior boundary) clearly defined with line,
	curve, and offset labels, also identify and show dimensions to any existing (found) street monuments.
	o Review narrative on ROS Map(s) for an explanation of retracement of existing street rights-of-way.
	o Proposed changes to existing street rights-of-way shown per governing agency's request.
	Existing easements of record, evidence of possible prescriptive easements, and proposed easements to be shown on
	plat.
	O Review title report for any reference to existing easements.
	• Existing easements are to be depicted graphically on the plat along with references to their instrument(s) of record
	or to ROS map(s) asserting any observed evidence of possible unrecorded, statutory, or prescriptive easements,
	said easements are to be clearly defined with line and curve labels, centerline offsets, and dimensions to future
	<ul> <li>ownership interest lines (with some exception).</li> <li>Public utility easements to be shown along with any other easements as may be required.</li> </ul>
	Owner's dedication and consent to record to include operative language per governing agency.
Ш	
	Owners dedication to include specific conveyance language (who it is in favor of) and declared purpose for each particular easement type created by the plat.
	Interior streets, lots, and easements to be adequately labeled with necessary line, curve, and offset dimensions.
	<ul> <li>Boundary, street, lot or unit figures to close mathematically.</li> </ul>
	o Check that the total area of the exterior boundary is equal to the sum of the interior streets and lots/units areas.
	Lot or unit reference, block or building reference, street or site address, street name and coordinate address,
	acreage or square footage for all parcels, units, or lots, and length and width of the blocks and lots intended for
	sale [10-9a-603(2)(c), 17-27a-603(2)(c)]. Names required for non-linear streets (may not duplicate existing street
	names within the County).
	Street monuments (to be set) depicted at street centerline intersections and at radius points of cul-de-sacs, and at other
	points needed to adequately determine rights-of-way, e.g. PIs (if within asphalt), PCs, PTs, or Midpoints.
	<ul> <li>Consecutive monument connecting lines defined with monument to monument bearings and distances.</li> </ul>
	Plat Notes to include:
	o 5/8" x 24" rebar with survey cap to be placed at all lot corners (length may be limited due to soil conditions). Cap
	shall include the business name or "P.L.S." followed by the license number of the surveyor in charge. Off-set
	pins to be placed in the back of the curb (or as required by governing agency) where applicable, in lieu of rebar
	and cap at front corners.
	<ul> <li>Other notes as deemed necessary by surveyor, or as required governing agency.</li> </ul>
	Approval blocks and miscellaneous requirements per governing agency (10-9a-604, 17-27a-604).

### 15. Sample Plats



GRANTSVILLE CITY FIRE DEPARTMENT

DIRECTOR, GRANTSVILLE CITY PUBLIC WORKS

### SURVEYOR'S CERTIFICATE

, do hereby certify that I am a Professional Land Surveyor, and that I hold Certificate No. cordance with Title 58, Chapter 22 of Utah State Code. I further certify by authority of the owners(s) that I have completed Survey of the property described on this Plat in accordance with Section 17-23-17 of said Code, have verified all easurements, and have subdivided said tract of land into lots, a parcel, streets, and easements, to be hereafter known as WELLS CROSSING SUBDIVISION PHASE 4, and the same has, or will be correctly surveyed and monumented on the round as shown on this Plat, and that this Plat is true and correct.



03/16/2021

**BOUNDARY DESCRIPTION** 

A PART OF THE SE1/4 & SW1/4 OF SECTION 1. TOWNSHIP 3 SOUTH. RANGE 6 WEST, SALT LAKE BASE & MERIDIAN MORE PARTICULARLY DESCRIBED AS FOLLOWS:

BEGINNING AT THE SOUTHWEST CORNER OF LOT 120, WELLS CROSSING SUBDIVISION PHASE 1, A RECORDED AT ENTRY NO. 488458 IN THE TOOELE COUNTY RECORDERS OFFICE, SAID POINT BEING S89°52'18"W 1. TOWNSHIP 3 SOUTH, RANGE 6 WEST, SALT LAKE BASE AND MERIDIAN, AND RUNNING 196.00 FEET; THENCE S00°04'09"E 64.29 FEET; THENCE S89°55'51"W 66.00 FEET; THENCE S89°40'00"W 1,156.22 FEE PARCEL: THENCE N00°08'42"E 57.22 FEET ALONG THE EASTERLY LINE OF SAID GRANTSVILLE CITY PARCEL TO T THE NORTHWEST CORNER OF LOT 119 OF SAID WELLS CROSSING PHASE 1 SUBDIVISION; THENCE ALONG T BOUNDARY OF SAID WELLS CROSSING PHASE 1 THE FOLLOWING FOUR (4) COURSES, (1) S00°04'22"E 226.32 FEET THENCE (2) S89°23'13"W 17.13 FEET; THENCE (3) S00°36'47"E 66.00 FEET; THENCE (4) S00°04'09"E 112.29 FEET TO THE

CONTAINS: 20.39 ACRES+/-, 31 LOTS AND PARCEL A

# OWNER'S DEDICATION

KNOW ALL MEN BY THESE PRESENTS THAT THE UNDERSIGNED ARE THE OWNERS OF THE HEREON DESCRIBED TRACT OF LAND AND HEREBY CAUSE THE SAME TO BE DIVIDED INTO LOTS, A PARCEL, AND STREETS TOGETHER WITH EASEMENTS AS SET FORTH HEREAFTER TO BE KNOWN AS

## WELLS CROSSING SUBDIVISION PHASE 4

THE UNDERSIGNED OWNERS HEREBY DEDICATE TO GRANTSVILLE CITY ALL THOSE TRACTS OF LAND DESIGNATED ON THIS PLAT AS STREETS, THE SAME TO BE USED AS PUBLIC THOROUGHFARES FOREVER. THE UNDERSIGNED OWNERS ALSO HEREBY CONVEY TO GRANTSVILLE CITY AND TO ANY AND ALL PUBLIC UTILITY COMPANIES A PERPETUAL, NON-EXCLUSIVE EASEMENT OVER THE PUBLIC UTILITY AND DRAINAGE EASEMENTS SHOWN ON THIS PLAT, THE SAME TO BE USED FOR DRAINAGE AND THE INSTALLATION, MAINTENANCE AND OPERATION OF UTILITY SERVICE LINES AND FACILITIES. THE UNDERSIGNED OWNERS ALSO HEREBY CONVEY ANY OTHER EASEMENTS AS SHOWN AND/OR NOTED ON THIS PLAT TO THE PARTIES INDICATED AND FOR THE PURPOSES SHOWN HEREON

### CORPORATE ACKNOWLEDGMENT

COUNTY OF Salt Lake

ON THE 18th DAY OF March March

A.D. 20 21 PERSONALLY APPEARED BEFORE
NOTARY PUBLIC, IN AND FOR THE COUNTY OF
IN SAID STATE OF UTAH, MINISTER OF STATE OF UTAH, THE COUNTY OF BEING DULY SWORN, ACKNOWLEDGED TO ME THAT HE/SHE IS THE Vice President DRP MANAGEMENT INC. A UTAH INC. AND THAT HE SIGNED THE OWNERS DEDICATION FREELY AND VOLUNTARILY FOR AND IN BEHALF OF SAID COMPANY FOR THE PURPOSES THEREIN MENTIONED.

MY COMMISSION EXPIRES: 10/21/22

A NOTARY PUBLIC COMMISSIONED IN STAH RESIDING IN **SAH LAKE** COUNTY

MY COMMISSION No. 702687

Julianne Bennett PRINTED FULL NAME OF NOTARY

## LIMITED PARTNERSHIP ACKNOWLEDGMENT

COUNTY OF Salt Lake

ON THE 18<sup>th</sup> DAY OF Morch A.D. 20 21 PERSONALLY APPEARED BEFORE ME, THE UNDERSIGNED NOTARY PUBLIC, IN AND FOR THE COUNTY OF Salt Lake , in said state of Utah, Steven L. Hardy , who after being duly sworn, acknowledged to me that he/she is a partner of the FIRM OF A.W. HARDY FAMILY INVESTMENTS, L.P. A UTAH LIMITED PARTNERSHIP, AND THAT HE/SHI SIGNED THE OWNERS DEDICATION FREELY AND VOLUNTARILY FOR AND IN BEHALF OF SAID COMPANY FOR THE PURPOSES THEREIN MENTIONED.

MY COMMISSION EXPIRES: 10 21 22

A NOTARY PUBLIC COMMISSIONED IN NOTARY PUBLIC COMMISSIONED IN SAH LAKE, COUNTY

MY COMMISSION No. 702681

Julianne Bennett PRINTED FULL NAME OF NOTARY

# WELLS CROSSING **SUBDIVISION**

PHASE 4

LOCATED IN THE SE1/4 & SW1/4 OF SECTION 1, T3S, R6W, SALT LAKE BASE & MERIDIAN GRANTSVILLE CITY, TOOELE COUNTY, UTAH

## TOOELE COUNTY RECORDER

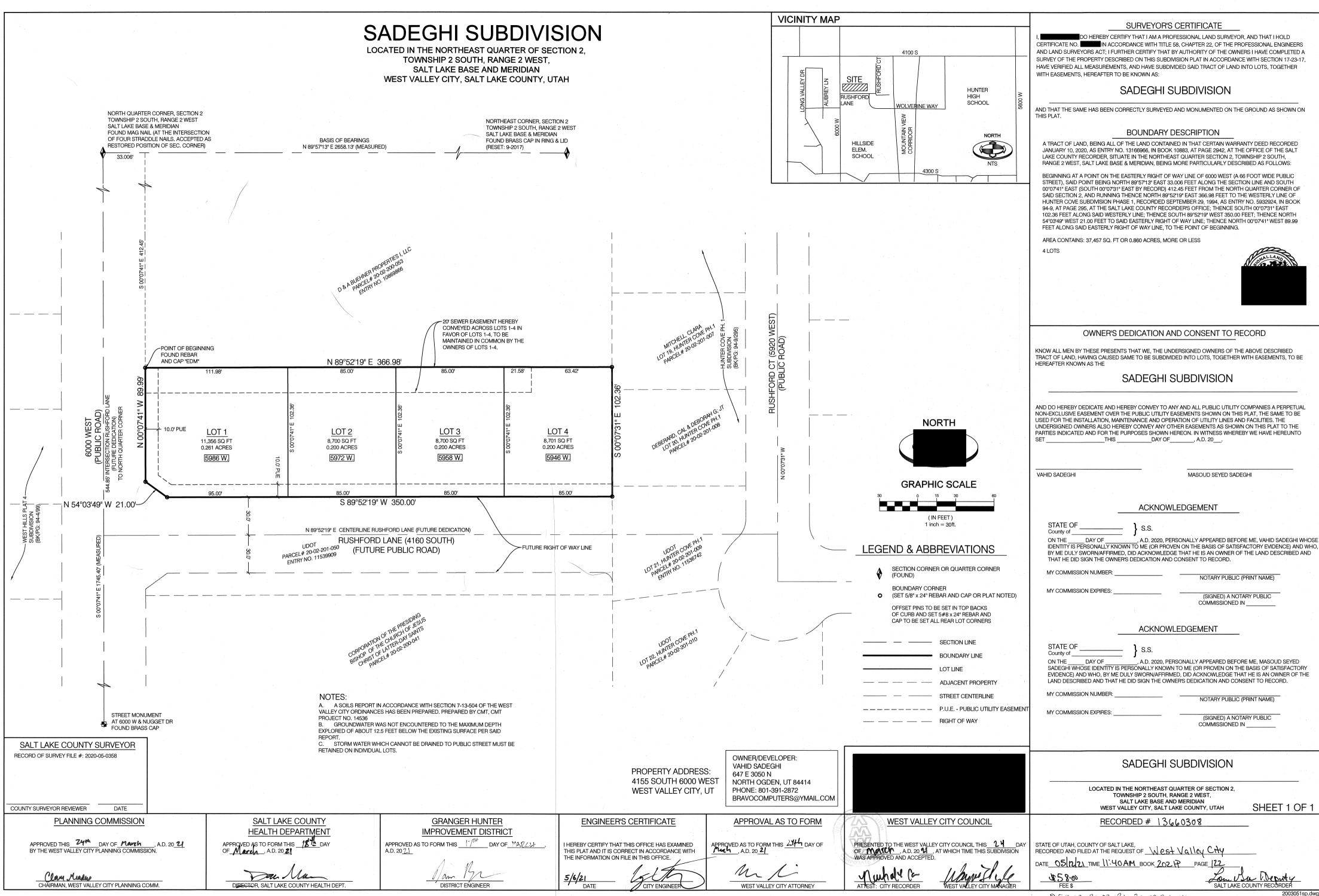
STATE OF UTAH, COUNTY OF TOOELE, RECORDED & FILED AT THE REQUEST OF DRP Management, A.W. Family Investments LTD DATE 4/0/21 TIME 1:01 p.m. BOOK 21 PAGE 70

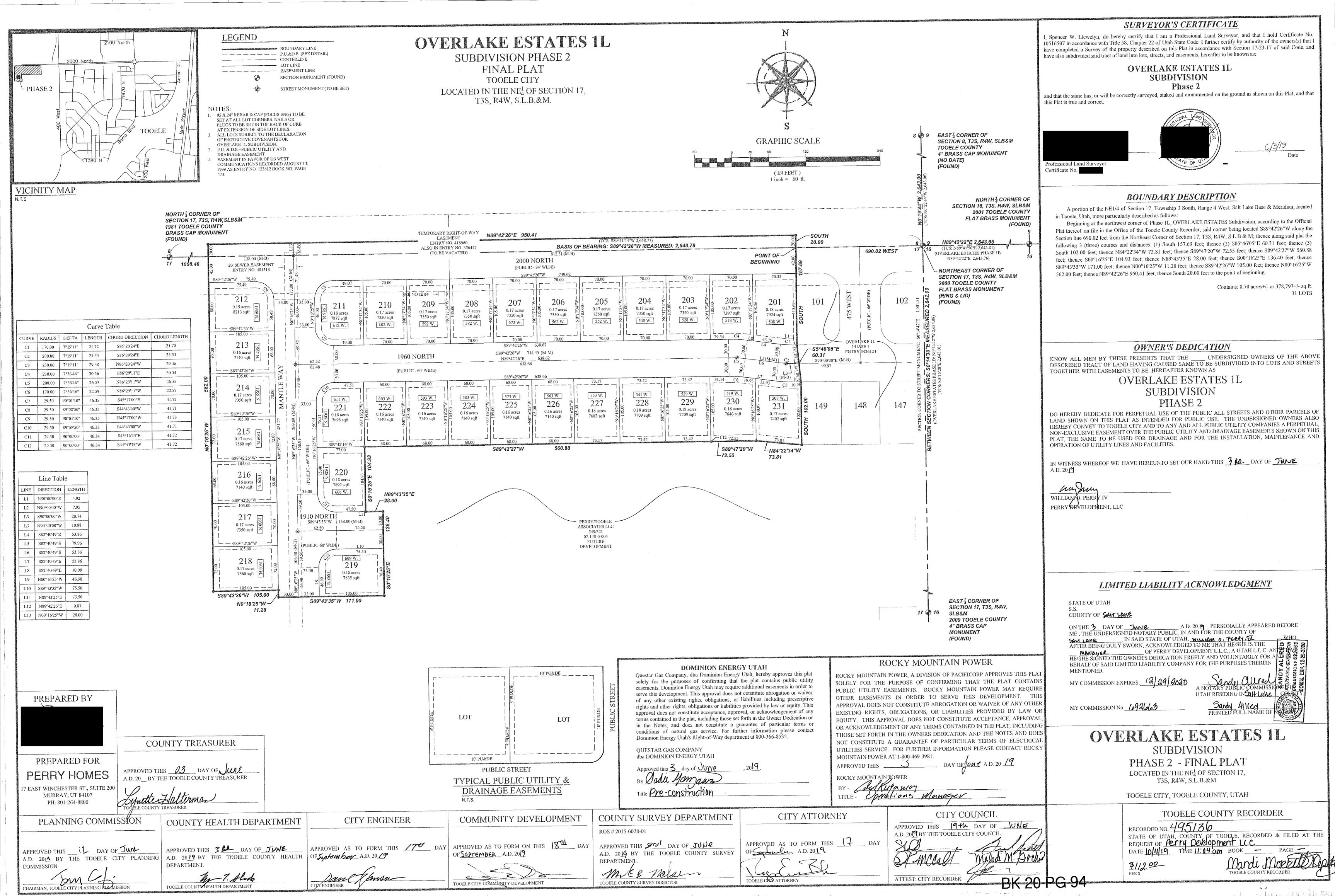
TOOELE COUNTY RECORDER

Mapper

BK21 PG70

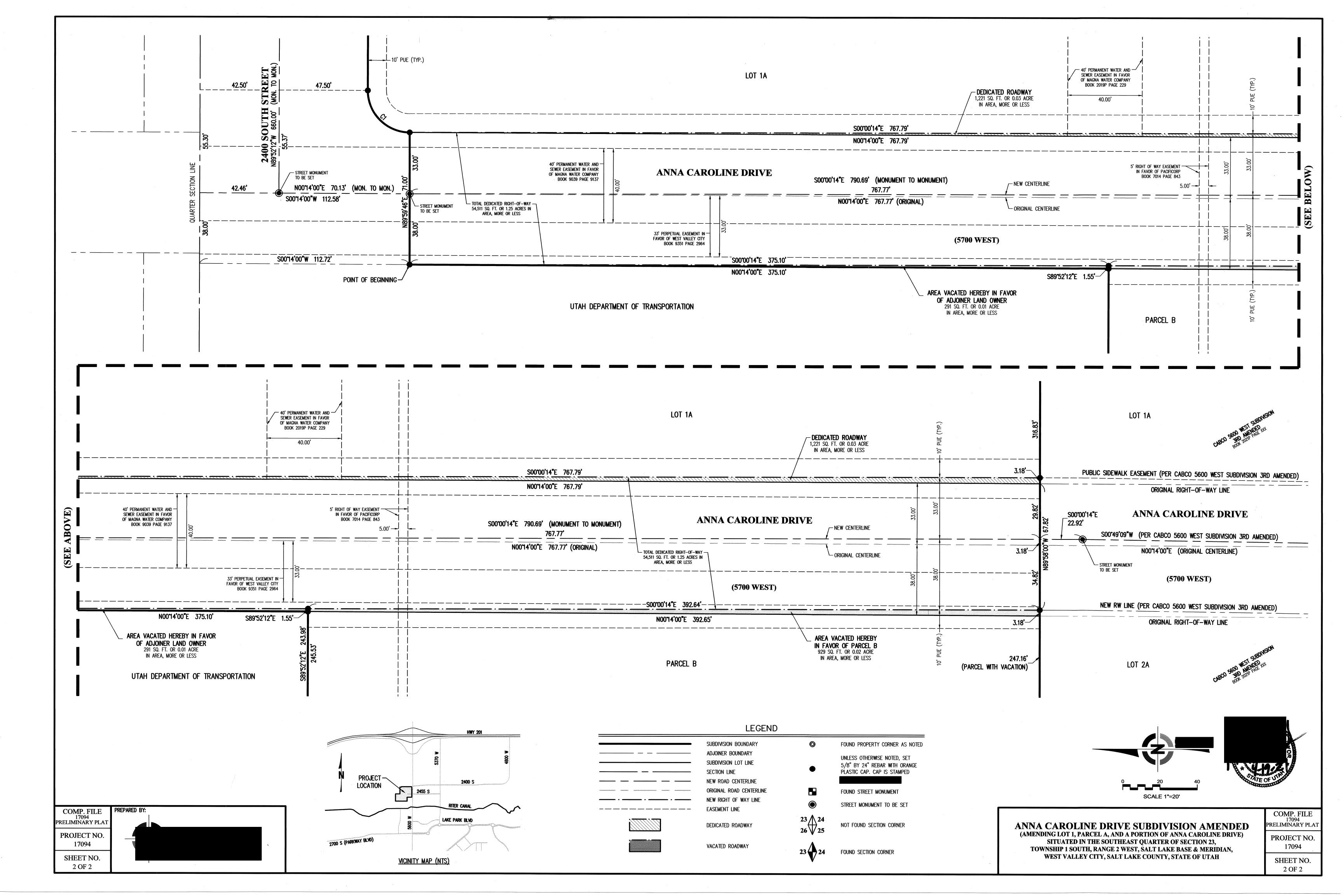
GRANTSVILLE CITY ENGINEER

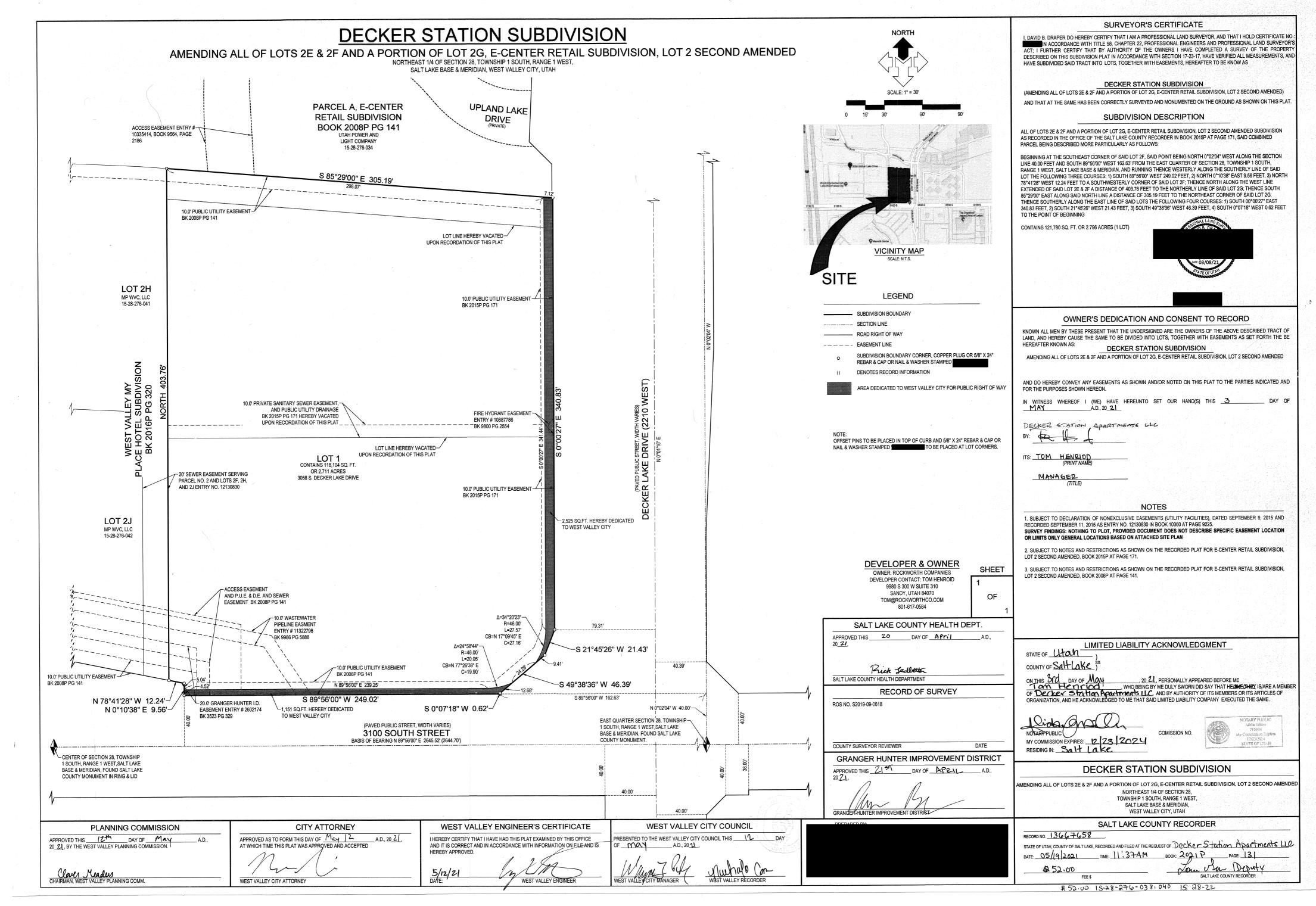




ANNA CAROLINE DRIVE SUBDIVISION AMENDED **SURVEYOR'S CERTIFICATE** DO HEREBY CERTIFY THAT I AM A PROFESSIONAL LAND SURVEYOR, HOLDING CERTIFICATE NUMBER (AMENDING LOT 1, PARCEL A AND A, PORTION OF ANNA CAROLINE DRIVE) HAPTER 22. OF THE PROFESSIONAL ENGINEERS AND LAND SURVEYORS ACT: I FURTHER CERTIFY THAT BY AUTHORITY OF THE OWNERS I HAVE COMPLETED A SURVEY DESCRIBED ON THIS SUBDIVISION PLAT IN ACCORDANCE WITH SECTION 17-23-17. HAVE VERIFIED ALL MEASUREMENTS, AND HAVE SUBDIVIDED SAID SITUATED IN THE SOUTHEAST QUARTER OF SECTION 23, PARCEL(S) OF LAND INTONLOTS AND STREETS, TOGETHER WITH EASEMENTS HEREAFTER TO BE KNOWN AS: "ANNA CAROLINE DRIVE SUBDIVISION AMENDED" AND THAT TOWNSHIP 1 SOUTH, RANGE 2 WEST, SALT LAKE BASE & MERIDIAN, THE SAME HAS BEEN CORRECTLY MONUMENTED ON THE GROUND AS SHOWN ON THIS PLAT. WEST VALLEY CITY, SALT LAKE COUNTY, STATE OF UTAH SEE DETAIL "A" BASIS OF BEARING =  $N.89^{\circ}52'12''W$ . DATE OF PLAT: APRIL 19, 2021 N.89°52'12"W. (M) N.89°52'12"W. (ARP) 5303.61' (M) 5303.13' (ARP) (EAST 1/4 CORNER TO WEST 1/4 CORNER) EAST 1/4 CORNER OF SEC. 23, T1S, R2W, SLB&M \_\_\_ -2648.57' (M) 2647.35' (ARP) (EAST 1/4 COR TO CENTER 1/4 COR) 698.00 ' (POB TIE) FOUND 2.5" FLAT 2655.78" (ARP) BRASS CAP (1S2W2306) N89°52'12"W 660.00' (MON. TO MON.) **LEGAL DESCRIPTION** WEST 1/4 CORNER OF CENTER 1/4 CORNER OF S00°14'00"W 112.72' SEC. 23, T1S, R2W, SLB&M LOT 1, PARCEL A, AND PORTION OF ANNA CAROLINE DRIVE (5700 WEST) OF ANNA CAROLINE DRIVE SUBDIVISION RECORDED AS ENTRY NO. 13052180 IN BOOK 2019P AT SEC. 23, T1S, R2W, SLB&M 2400 SOUTH STREET (POB TIE) -43.14' (M) 43.12' (RECORD MON. TO MON. FOUND REBAR PAGE 229 IN THE OFFICE OF THE SALT LAKE COUNTY RECORDER, ALSO SITUATE IN THE SOUTHEAST QUARTER OF SECTION 23, TOWNSHIP 1 SOUTH, RANGE 2 WEST FOUND 2.5" BRASS CAP PER WEST VALLEY TRUCK CENTER, LOTS 16, 17, S89°52'12"E 541.52' (1S2W2305) SALT LAKE BASE & MERIDIAN, SALT LAKE COUNTY, UTAH. THE BOUNDARIES OF WHICH ARE MORE PARTICULARLY DESCRIBED AS FOLLOWS: (1S2W2206) N89°59'46"E 71 & 31 AMENDED - BOOK 2015P PAGE 204) BEGINNING AT A POINT IN A WESTERLY BOUNDARY LINE OF SAID ANNA CAROLINE DRIVE SUBDIVISION, SAID POINT IS 698.00 FEET N.89°52'12"W. ALONG THE QUARTER -STREET MONUMENT POINT OF BEGINNING SECTION LINE TO THE NORTHWEST CORNER OF SAID ANNA CAROLINE DRIVE SUBDIVISION AND ALONG SAID WESTERLY BOUNDARY LINE 112.72 FEET S.00°14'00"W. FROM 2400 S 5600 W THE EAST QUARTER CORNER OF SAID SECTION 23 (NOTE: BASIS OF BEARING IS N.89'52'12"W. BETWEEN THE FOUND BRASS CAP MONUMENTS REPRESENTING THE EAST FOUND 4" FLAT BRASS CAP (14243022) 10' PUE (TYP.)→ AND 2) SOUTHEASTERLY ALONG THE ARC OF SAID CURVE 15.73 FEET THROUGH A CENTRAL ANGLE OF 90°06'10" (NOTE: CHORD FOR SAID CURVE BEARS S.44°49'06"| FOR A DISTANCE OF 14.15 FEET) TO THE WESTERLY RIGHT OF WAY LINE OF 5600 WEST STREET (SR-172); THENCE ALONG SAID WESTERLY RIGHT OF WAY LINE S.00°14'00"W. 566.27 FEET; THENCE N.89°52'12"W. 253.99 FEET; THENCE S.00°14'00"W. 213.52 FEET TO THE NORTHERLY BOUNDARY LINE OF CABCO 5600 WES UTAH DEPARTMENT OF TRANSPORTATION LOT 1A SUBDIVISION 3RD AMENDED RECORDER AS ENTRY NO. 13691654 IN BOOK 1191 AT PAGE 575 IN THE OFFICE OF THE SALT LAKE COUNTY RECORDER: THENCE TAX ID NO. 14-23-400-047 ALONG SAID NORTHERLY BOUNDARY LINE N.89°58'00"W. 634.99 FEET TO THE NORTHWEST CORNER OF SAID CABCO 5600 WEST SUBDIVISION 3RD AMENDED; THENCE 397,851 SQ. FT. OR 9.13 ACRES BOOK 9683 PAGE 624 N.0014'00"E. 393.06 FEET: THENCE S.8952'12"E. 243.98 FEET TO SAID WESTERLY BOUNDARY LINE; THENCE ALONG SAID WESTERLY BOUNDARY LINE N.0014'00"E IN AREA, MORE OR LESS BOOK 9683 PAGE 626 375.10 FEET TO THE POINT OF BEGINNING. BOOK 9683 PAGE 628 2443 S. ANNA CAROLINE DRIVE BOOK 9683 PAGE 630 BOOK 9683 PAGE 632 THE ABOVE DESCRIBED PARCEL OF LAND CONTAINS 549,429 SQUARE FEET OR 12.613 ACRES IN AREA, MORE OR LESS SURVEYOR'S NARRATIVE STREI IT IS THE INTENT OF THIS PLAT AND THE SURVEY ON WHICH IT IS BASED TO CORRECTLY REPRESENT THE BOUNDARY LINES AND PROPERTY CORNERS OF THE SUBJEC -40' PERMANENT WATER AND PARCEL. IT IS ALSO THE INTENT OF THIS PLAT TO ADJUST THE WESTERLY AND EASTERLY RIGHT OF WAY LINES OF ANNA CAROLINE DRIVE TO MATCH EXISTING SEWER EASEMENT IN FAVOR IMPROVEMENTS. THE BASIS OF BEARING IS N.89°52'12"W. BETWEEN THE FOUND BRASS CAP MONUMENTS REPRESENTING THE EAST QUARTER CORNER AND THE WEST OF MAGNA WATER DISTRICT QUARTER CORNER OF SECTION 23, TOWNSHIP 1 SOUTH, RANGE 2 WEST, SALT LAKE BASE AND MERIDIAN. THE FIELD DATA FOR THIS SURVEY WAS COLLECTED IN BOOK 2019P PAGE 229 JANUARY, 2021. ACCEPTED REBAR S89°52'12"E 243.98' 2455 SOUTH STREET OWNER'S DEDICATION AND CONSENT TO RECORD KNOW ALL MEN BY THESE PRESENTS THAT THE UNDERSIGNED ARE OWNERS OF THE ABOVE DESCRIBED TRACT OF LAND, AND HEREBY CAUSE THE SAME TO BE DIVIDED INTO AN AMENDED LOT AND A STREET TOGETHER WITH EASEMENTS AS SET FORTH TO BE HEREAFTER KNOWN AS -5' RIGHT OF WAY EASEMENT IN FAVOR OF PACIFICORP ANNA CAROLINE DRIVE SUBDIVISION AMENDED BOOK 7014 PAGE 843 UNDERSIGNED OWNERS ALSO HEREBY CONVEYS TO WEST VALLEY CITY AND TO ANY AND ALL PUBLIC UTILITY COMPANIES A PERPETUAL NON-EXCLUSIVE EASEMENT OVER THE PUBLIC UTILITY EASEMENTS SHOWN ON THIS PLAT, THE SAME TO BE USED FOR THE INSTALLATION, MAINTENANCE AND OPERATION OF UTILITY LINES AND FACILITIES. 53.00' 67.00° PARCEL B \_ DAY OF \_\_\_\_\_\_ A.D. 2021. N89°52'12"W 253.99' 96,776 SQ. FT. OR 2.22 ACRES IN AREA, MORE OR LESS FOUND & ACCEPTED -2476 S. ANNA CAROLINE DRIVE RON BIGELOW, MAYOR, WEST VALLEY CITY REBAR & CAP **PACIFICORP** TAX ID NO. 14-23-426-001 (LS 142-765) - (SEE SHEET - 2) BOOK 6849 PAGE 1680 Codee Raymond - UDOT Project Director **ACKNOWLEDGMENT** KORE REAL ESTATE HOLDINGS, LLC UTAH DEPARTMENT OF TRANSPORTATION TAX ID NO. 14-23-400-014 BOOK 10530 PAGE 4940 DIRECTOR OF RIGHT OF WAY Project Director STATE OF UTAH COUNTY OF SALT LAKE S.S. ON THIS DAY OF MAY, 2021, PERSONALLY APPEARED BEFORE ME, CHARLES STORMONT WHO BEING BY ME DULY SWORN, DID SAY THAT HE IS THE DEPARTMENT DIRECTOR OF RIGHT OF WAY, AND HE FURTHER ACKNOWLEDGED TO ME THAT THE WITHIN OWNER'S DEDICATION AND CONSENT TO FOUND REBAR & CAP -(NORTHERN ENGINEERING) 247.16 316.83 NORTH 1.7' FROM SCALE 1"=80' RECORD WAS SIGNED BY HIM IN BEHALF OF SAID UTAH DEPARTMENT OF TRANSPORTATION. PROPERTY CORNER N89°58'00"W 634.99' LOT 2A LOT 1A LOT 1 NOTARY PUBLIC NAME Angela C. Martin. COMMISSION NUMBER 1292133 **DETAIL "A"** MY COMMISSION EXPIRES Feb. 21, 2022 A NOTARY PUBLIC COMMISSIONED IN UTAH SECTION LINE 64.14 **ACKNOWLEDGMENT** (WEST VALLEY CITY) EAST 1/4 CORNER -STATE OF UTAH S.S. NOT FOUND. SOUTHEAST CORNER OF SEC 23, T1S, R2W, SLB&M. RE-ESTABLISHED BASED ON SALT LAKE COUNTY SURVEY MONUMENT RECORDS AND RECORD POINT OF BEGINNING TIES FROM WEST VALLEY PAVILION JUBDIVISION PLAT, BOOK 2008P PAGE 195 (SLCO MON REF NO 1S2W2301) 23 HE SIGNED THIS PLAT ENTITLED "ANNA CAROLINE DRIVE SUBDIVISION AMENDED" WHICH ALSO VACATES A PORTION OF ANNA CAROLINE DRIVE AS SHOWN ON SAID PLAT ON BEHALF OF WEST VALLEY CITY, BY AUTHORITY OF A RESOLUTION OF THE WEST VALLEY CITY COUNCIL, AND SAID-MAYOR BIGELOW ACKNOWLEDGED TO ME THAT SAID S.89°55'22"W. (C) S.89°54'40"W. (ARP) 2642.21' (C) 2641.45' (ARP) WEST VALLEY CITY EXECUTED THE SAME. ROAD CENTER LINE PARKWAY BOULEVARD (2700 SOUTH) SOUTH QUARTER CORNER OF NOTARY PUBLIC NAME HICKORY CAMPAC 63.10 SEC. 23, T1S, R2W, SLB&M FOUND 2.5" FLAT BRASS CAP COMMISSION NUMBER 7177 107

MY COMMISSION EXPIRES MACCO 31, 1015 MONUMENT (1S2W2302) A NOTARY PUBLIC COMMISSIONED IN UTAH 1. OFF-SET PINS TO BE PLACED IN TOP BACK OF CURB AND 5/8" X 24" REBAR WITH AN ORANGE PLASTIC CAP STAMPED 1 SALT LAKE COUNTY SURVEYOR TO BE PLACED AT ALL OTHER LOT CORNERS. WEST VALLEY CITY ANNA CAROLINE DRIVE SUBDIVISION AMENDED CURVE TABLE BEARING AND/OR DISTANCE DATA TAKEN FROM FIELD Unity Pride Progress (AMENDING LOT 1, PARCEL A, AND A PORTION OF ANNA CAROLINE DRIVE) S2019-05-0305 RECORD OF SURVEY FILE NO. SITUATED IN THE SOUTHEAST QUARTER OF SECTION 23, CURVE | RADIUS | DELTA LENGTH CHORD BEARING | CHORD LENGTH BEARING AND/OR DISTANCE DATA CALCULATED FROM TOWNSHIP 1 SOUTH, RANGE 2 WEST, SALT LAKE BASE & MERIDIAN, WEST VALLEY PAVILION SUBDIVISION PLAT. WEST VALLEY CITY **UTAH DEPARTMENT OF TRANSPORTATION** 22.50' 90'08'02" 35.40' N45°03'47"E 31.86 BEARING AND/OR DISTANCE DATA TAKEN FROM SALT WEST VALLEY CITY, SALT LAKE COUNTY, STATE OF UTAH 3600 SOUTH CONSTITUTION BLVD 4501 SOUTH CONSTITUTION BLVD LAKE COUNTY AREA REFERENCE PLAT. COUNTY SURVEYOR REVIEWER 10.00' 90'06'10" 15.73' S44'49'06"E 14.15 WEST VALLEY CITY, UT 84150 TAYLORSVILLE, UT 84129 PREPARED BY: COMP. FILE WEST VALLEY CITY PLANNING COMMISSION MAGNA WATER DISTRICT WEST VALLEY CITY ENGINEERING DIVISION **CITY ATTORNEY** WEST VALLEY CITY COUNCIL SALT LAKE COUNTY RECORDER COMP. FILE APPROVED THIS \_\_\_\_\_ DAY OF \_\_\_\_\_ A.D. 2021 APPROVED THIS 9th DAY OF JUNE PRELIMINARY PLAT THE WEST VALLEY CITY COUNCIL THIS \_\_\_\_\_\_\_ A.D. 2021 AND IS HEREBY APPROVED. APPROVED THIS \_\_\_\_ I HEREBY CERTIFY THAT I HAVE HAD THIS PLAT EXAMINED BY THIS RECORDED AND FILED AT THE REQUEST OF WOOT PRELIMINARY PLA BY THE WEST VALLEY CITY PLANNING COMMISSION. BY THE MAGNA WATER DISTRICT. OFFICE AND HAVE FOUND IT TO BE CORRECT IN ACCORDANCE WITH BY THE WEST VALLEY CITY ATTORNEY. RECORDED AS ENTRY NUMBER 13691655 PROJECT NO. INFORMATION ON FILE AND IS HEREBY APPROVED. PROJECT NO. 17094 17094 MAGNA WATER DISTRICT WEST VALLEY CITY MANAGER WEST VALLEY CITY MANAGER SHEET NO. CHAIRMAN, WEST VALLEY CITY PLANNING COMMISSION SHEET NO. 1 OF 2 PRINT NAME WEST VALLEY CITY ATTORNEY 1 OF 2 ATTEST: WEST VALLEY CITY RECORDER





#### WALLACE STEGNER ACADEMY SUBDIVISION SURVEYOR'S CERTIFICATE O HEREBY CERTIFY THAT I AM A PROFESSIONAL LAND SURVEYOR, AND THA IN ACCORDANCE WITH TITLE 58, CHAPTER 22, OF THE A SUBDIVISION LOCATED IN THE SOUTHEAST QUARTER OF SECTION 23 PROFESSIONAL ENGINEERS AND LAND SURVEYORS ACT, I FURTHER CERTIFY THAT BY AUTHORIT OF THE OWNERS I HAVE COMPLETED A SURVEY OF THE PROPERTY DESCRIBED ON THIS SUBDIVISION PLAT IN ACCORDANCE WITH SECTION 17-23-17, HAVE VERIFIED ALL MEASUREMENTS AND HAVE SUBDIVIDED SID TRACT OF LAND INTO LOTS, PARCELS, AND STREETS, TOGETHER WITH EASEMENTS, HEREAUTER TO BE KNOWN AS AND THE NORTHEAST QUARTER OF SECTION 26, TOWNSHIP 1 SOUTH, NOTES RANGE 2 WEST, SALT LAKE BASE AND MERIDIAN, OFFSET-PINS TO BE PLACED IN THE BACK OF THE LACE STEGNER ACADEMY SUBDIVISION CURB AND 5/8" x 24" REBAR AND CAP STAMPED WEST VALLEY CITY, SALT LAKE COUNTY, UTAH AND THAT THE SAME HAS BEEN CORRECTLY SURVEYED AND MONUMENTED ON THE GROUND AS SHOWN ON THIS PLAT. TO BE PLACED AT ALL 2. BUILDING PERMITS WILL NOT BE ISSUED FOR ANY EAST 1/4 CORNER STRUCTURE UNTIL I) ASPHALT PAYING IS INSTALLED SECTION 23, TIS, R2W SLB&M, U.S. SURVEY AND 2) FIRE HYDRANTS ARE INSTALLED, APPROVED (NOT FOUND) THIS AREA IS ADJACENT TO AGRICULTURALLY ZONE CENTER OF PROPERTY AND IS SUBJECT TO THE NORMAL, EVERYDAY SOUNDS, ODORS, AND ALL OTHER SECTION 23, TIS, R2W SLB&M, U.S. SURVEY ASPECTS ASSOCIATED WITH AN AGRICULTURAL (FOUND REBAR 4. ALL STREET MONUMENTS TO BE SET PER SALT LAKE IN CONCRETE) **BOUNDARY DESCRIPTION** ICO MULTIFAMILY ICO MULTIFAMILY A PART OF THE SOUTHEAST QUARTER OF SECTION 23, AND THE NORTHEAST QUARTER OF SECTION 26, TOWNSHIP I SOUTH, RANGE 2 WEST, SALT LAKE BASE AND MERIDIAN, U.S. SURVEY, WEST VALLEY CITY, SALT LAKE COUNTY, UTAH HOLDINGS LLC HOLDINGS LLC BEGINNING AT THE SOUTH QUARTER CORNER OF SAID SECTION 23, RUNNING THENCE NORTH $0^{\circ}05'37''$ EAST 510.36 FEET ALONG THE QUARTER SECTION LINE; THENCE DUE EAST 591.34 FEET <u>EAST 591.34</u> TO THE WESTERLY LINE OF ROCKY MOUNTAIN POWER PROPERTY (ENTRY NO. 12047072); THENCE TWO (2) COURSES SOUTHERLY ALONG SAID WESTERLY LINE AS FOLLOWS: (1) SOUTH 2°47'55" WEST 183.63 FEET; AND (2) SOUTH 5°42'28" WEST 324.86 FEET TO THE NORTHERLY **CURVE DATA** RIGHT-OF-WAY LINE OF PARKWAY BOULEVARD; THENCE SOUTH 88°55"10" WEST 128.56 FEET ALONG SAID NORTHERLY RIGHT-OF-WAY LINE; THENCE SOUTHWESTERLY 180.11 FEET ALONG THE ARC OF A 2046.50 FOOT RADIUS CURVE TO THE LEFT THROUGH A DELTA ANGLE OF 5°02'33" CURVE DELTA RADIUS LENGTH CHORD BEARING 17°08'24" | 200.00 | 59.83 | 59.61 | 5 8°28'35" E AND LONG CHORD OF SOUTH 80°41'20" WEST 180.05 FEET TO SAID NORTHERLY RIGHT-OF-WAY LINE OF PARKWAY BOULEVARD; THENCE SOUTH 69°50'29" WEST 260.48 FEET ALONG SAID 20°47'|9" | 200.00 72.57 72.17 5 10°29'17" W NORTHERLY RIGHT-OF-WAY LINE TO THE QUARTER SECTION LINE; THENCE NORTH 0°04'54" WES 117.64 FEET ALONG SAID QUARTER SECTION LINE TO THE POINT OF BEGINNING. C3 20°52'57" 200.00 72.89 72.49 5 10°26'28" W 2046.50 129.93 129.91 CONTAINS: 312,522 SQ.FT. OR 7.175 ACRES, I LOT AND I PARCEL 3°58'34" 2046.50 142.02 141.99 5 76°10'46" W 88°45'44" | 20.00 30.98 27.98 N 61°25'39" W OWNER'S DEDICATION & CONSENT TO RECORD MARTIN, ALICE TRUST 17.07 1953.50 KNOW ALL MEN BY THESE PRESENTS THAT THE UNDERSIGNED ARE THE OWNERS OF THE ABOVE DESCRIB 31.89 28.62 5 28°38'23" W 91°22'20" | 20.00 TRACT OF LAND, AND HEREBY CAUSE THE SAME TO BE DIVIDED INTO LOTS, PARCELS AND STREETS, TOGETHER WITH EASEMENTS AS SET FORTH TO BE HEREAFTER KNOWN AS WALLACE STEGNER 17°08'24" | 227.00 5 8°28'35" E ACADEMY SUBDIVISION AND DO HEREBY DEDICATE AND GRANT A PRIVATE RIGHT-OF-WAY EASEMENT FOR INGRESS AND EGRESS TO THE ADJACENT PROPERTY, FOR THE BENEFIT OF SAID PROPER OWNER, THEIR SUCCESSORS AND/OR ASSIGNS; AND DO HEREBY DEDICATE AND GRANT AN 20 FOOT WIDE EASEMENT TO MAGNA WATER DISTRICT FOR THE INSTALLATION, OPERATION, AND MAINTENANCE OF 17°08'24" N 8°28'35" W 20°47'19" 173.00 62.77 62.43 N 10°29'17" E EASEMENT TO MAGNA WATER DISTRICT FOR THE INSTALLATION, OPERATION, AND MAINTENANCE OF SANITARY SEWER FACILITIES, AND DO HEREBY DEDICATE FOR THE PREPETUAL USE OF THE PUBLIC ALL ROADS AND OTHER AREAS SHOWN ON THIS PLAT AS INTENDED FOR PUBLIC USE. THE UNDERSIGNED ONNERS ALSO HEREBY CONVEY TO ANY AND ALL PUBLIC UTILITY COMPANIES A PERPETUAL, NON-EXCLUSIVE EASEMENTS ASSEMENTS SHOWN ON THIS PLAT. THE SAME TO BE USED FOR THE INSTALLATION, MAINTENANCE AND OPERATION OF UTILITY LINES AND FACILITIES. THE UNDERSIGNED OWNERS ALSO HEREBY CONVEY ANY OTHER EASEMENTS AS SHOWN ON THIS PLAT TO THE PARTIES INDICATED AND FOR THE PURPOSES SHOWN HEREON, WEST VALLEY CITY HEREBY VACATES A PORTION OF PARKWAY BOULEVARD AS SHOWN AND NOTED ON THIS PLAT. 20°47'|9" | 227.00 | 82.36 81.91 ROCKY MOUNTAIN 20°52'57" 173.00 63.05 62.70 5 10°26'28" W <u>POWER</u> ENTRY# 12097072 CI4 20°52'57" 227.00 82.73 82.28 N 10°26'28" E 254,657 SQ. FT. PRIVATE RIGHT-OF-WAY 5.846 ACRES EASEMENT HEREBY CI5 | 12°39'23" | 2046.50 | 452.06 | 451.14 | 5 80°31'10" W 2671 5. SIGNED THIS 24 DAY OF March 2021. OF ADJACENT **VICINITY MAP** N 69°44'53" W\_ 25.15 50.0' TEMP. UDOT **ACKNOWLEDGMENT** 75.0' GAS EASEMENT RIGHT-OF-WAY EN. 12197260 STATE OF UTAH COUNTY OF DAYS EN. 12161907, PARCEL A BK. 10375 THE FOREGOING INSTRUMENT WAS ACKNOWLEDGED BEFORE ME THIS 24th DAY 0.490 ACRES OF March , 2021 BY Shelden Killpack WITH WEST VALLEY SCHOOL DEVELOPMENT II, LL 5998 W. PARKWAY BLVD. RESIDING AT: HODDER, WT Gabriel J. Clark 656 SQ. FT. HEREBY COMMISSION NUMBER: 694043 GABRIEL S. DEDICATED TO WEST VALLEY CITY FOR SOUTH 1/4 CORNER MY COMMISSION EXPIRES: 4/26/21 SECTION 23, TIS, R2W SLB&M, U.S. SURVEY (TOTAL LOT-PUBLIC RIGHT-OF-WAY ROCKY MOUNTAIN SOUTHWEST CORNER POWER EASEMENT (FOUND BRASS CAP) TEMP UDOT EASEMENT EN. 13118457 ACKNOWLEDGMENT SLB&M. U.S. SURVEY EN. 12841363-BK. 10857, PG. 736 1,098 SQ.FT. OF PARKWAY BK. 10708, PG. 7986 (FOUND BRASS CAP) (BASIS OF BEARINGS) BLVD. HEREBY VACATED LEGEND STATE OF UTAH 2640.58 MEAS. N 89°55'23" E N 89°55'30" E 2642.28' CALC BY WEST VALLEY CITY IN 2641.45' ARP) --- BOUNDARY LINE FAVOR OF LOT (N 89°54'40" E 2641.45' ARP) THE FOREGOING INSTRUMENT WAS ACKNOWLEDGED BEFORE ME THIS $25^{\text{TH}}$ day OF MARCH, 2021 BY STEPHEN HOPKINS WITH ICO MULTIFAMILY HOLDINGS, LLC ----- PUBLIC UTILITY EASEMENT (PUE) LINE RESIDING AT: LEHL UT DEANNE CLAYTON **DEANNE CLAY** - - AD IACENT PROPERTY N 88°55'10" E 2316.57 (CALC. FROM ARP) NOTARY PUBLIC - STATE SOUTHEAST CORNER COMMISSION NUMBER: 707812 - CENTERLINE SECTION 23, TIS, R2M COMMISSION# Peanse Clayton MY COMMISSION EXPIRES: 8/20/2023 Δ=5°02'33" SLB&M. U.S. SURVEY (NOT FOUND) MARTIN, ALICE R=2046.50 STREET MONUMENT TO BE SET PER SALT LAKE COUNTY SURVEYOR'S -L=180.11' WEST VALLEY CITY ACKNOWLEDGMENT ENTRY# 12128525 CH=180.05' PROPERTY / LOT CORNER S 80°41'20" W STATE OF UTAH PARKWAY BOULEVARD FOUND OR TO BE SET WITH STREET MONUMENT ON THIS 12 DAY OF ATVIL , 2021, PERSONALLY APPEARED BEFORE ME RON BIGELON, SIGNER OF THE HEREON OWNER'S DEDICATION AND CONSENT TO RECORD, WHO BEING BY ME DULY SWORN DID SAY THAT HE IS THE MAYOR OF WEST VALLEY CITY, A MUNICIPAL CORPORATION OF THE STATE OF UTAH, AND THAT HE SIGNED THIS PLAT ENTITLED WALLACE STEGNER ACADEMY SUBDIVISION WHICH ALSO VACATES A PORTION OF PARKWAY BOULEVARD!, ON BEHALF OF WEST VALLEY CITY, BY AUTHORITY OF A RESOLUTION OF WEST VALLEY CITY COUNCIL, AND SAID MAYOR BIGELOW ACKNOWLEDGED TO MESAID WEST VALLEY CITY EXECUTED THE SAME. PROPOSED CENTER LINE PER WEST (MON TO BND.) (FOUND BRASS CAP) STAMPED VALLEY CITY AREA HEREBY DEDICATED TO PROPOSED RIGHT-WEST VALLEY CITY FOR PUBLIC N 82°34'39" E 2645.TT MEAS. (N 82°33'00" E 2645.6T ARP) N 72°30'55" E 262.55' OF-WAY PER WEST STREET MONUMENT (MON TO MON) SALT LAKE COUNTY SURVEYOR'S OFFICE (FOUND BRASS CAP) AREA HEREBY VACATED BY EXISTING RIGHT-OF-WAY Com # 699519 WEST VALLEY CITY AS MONUMENTED N 63°00'32" E 103.28' Com EXC. 3-16-2022 RECORD OF SURVEY FILE NO. (MON TO MON) WALLACE STEGNER ACADEMY SUBDIVISION S2021-02-0091 STREET MONUMENT A SUBDIVISION LOCATED IN THE SOUTHEAST QUARTER OF SECTION 23 AND THE (FOUND BRASS CAP) JACKETTA ACRES BOOK 93-8 PAGE 201 NORTHEAST QUARTER OF SECTION 26, TOWNSHIP 1 SOUTH, RANGE 2 WEST, SALT LAKE BASE AND MERIDIAN, WEST VALLEY CITY, SALT LAKE COUNTY, UTAH OUNTY SURVEYOR REVIEWER MAGNA WATER DISTRICT **HEALTH DEPARTMENT** PLANNING COMMISSION CITY ENGINEER'S APPROVAL CITY ATTORNEY'S APPROVAL WEST VALLEY CITY APPROVAL SALT LAKE COUNTY RECORDER Request: West Valley City ENTRY NO.13639979 FEE PAID \$52.00 FILED FOR APPROVED THIS 51 DAY OF APRIL 20 21 BY THE MAGNA WATER DISTRICT. THIS PLAT AND ANY DEDICATIONS HEREIN ABPROVED THIS \_\_\_\_\_ DAY OF \_\_\_\_\_\_\_, 2021 BY THE SALT LAKE COUNTY HEALTH DEPARTMENT. PPROVED THIS \_ 74 DAY OF APPROVED BY THE WEST VALLEY CITY ATTORNEY'S OFFICE THIS #4 DAY OF 40.1 \_\_\_\_\_ 20\_21. HEREBY CERTIFY THAT THIS OFFICE APPROVED AND ACCEPTED BY THE CITY Apr.) , 20.21 BY THE WEST VALLEY CITY PLANNING COMMISSION. HAS EXAMINED THIS PLAT AND IT IS CORRECT IN ACCORDANCE WITH COUNCIL OF WEST VALLEY CITY THIS 4 DAY Horily 200 NFORMATION ON FILE IN THIS OFFICE. RECORD AND RECORDED THIS 22 MI DAY OF ADM ... , 2021 AT 11:33AM IN BOOK 2021P Mrsi Muhale Comal CHAIR, PLANNING COMMISSION WEST VALLEY CITY ENGINEER 4/22/21 GENTRA MANAGER SALT LAKE COUNTY HEALTH DEPARTMENT OFFICIAL RECORDS PAGE 091 CITY ATTORNEY

\$52.00 14-23-41 14-23-202-003 14-26-406-052